


Edgecliff Station Upgrade

Arboricultural Impact Assessment

Prepared for Transport for New South Wales

17 November 2017



DOCUMENT TRACKING

Item	Detail						
Project Name	AIA – Edgecliff Station Upgrade						
Project Number	17SUT - 8747						
Project Manager	Lex Atkins 0422 205 726 Suite 2, Level 3 668 Old Princes Highway Sutherland NSW 1499						
Prepared by	Lex Atkins - Consulting Arborist Diploma of Arboriculture (AQF 5)						
Reviewed by	Beth Medway						
Approved by	Beth Medway						
Status	Draft						
Version Number	2						
Last saved on	17 November 2017						

This report should be cited as 'Eco Logical Australia 2017. *Edgecliff Station Upgrade – Arboricultural Impact Assessment.* Prepared for Transport for New South Wales.'

Disclaimer

This document may only be used for the purpose for which it was commissioned and in accordance with the contract between Eco Logical Australia Pty Ltd and Transport for New South Wales. The scope of services was defined in consultation with Transport for New South Wales by time and budgetary constraints imposed by the client, and the availability of reports and other data on the subject area. Changes to available information, legislation and schedules are made on an ongoing basis and readers should obtain up to date information.

Eco Logical Australia Pty Ltd accepts no liability or responsibility whatsoever for or in respect of any use of or reliance upon this report and its supporting material by any third party. Information provided is not intended to be a substitute for site specific assessment or legal advice in relation to any matter. Unauthorised use of this report in any form is prohibited.

All trees have been assessed based on the observations from the site inspection and information presented by the client or relevant parties at the time of inspection. No responsibility can be taken for incorrect or misleading information provided by the client or other parties.

Trees are living organisms. As such, their health and structure may alter, they will grow and their environmental circumstances may change from the time of the site inspection upon which this assessment is based. Trees, as with all living things, pose some level of risk.

Tree risk assessments are valid for 12 months after the date of inspection, unless otherwise stated. Any significant change to the subject tree(s) or surrounding environment, including significant or catastrophic storm/wind events will require the immediate re-inspection and assessment of the tree(s).

Trees fail in ways that the arboricultural community are yet to fully understand. There is no guarantee expressed or implied that failure or deficiencies may not arise of the subject trees in the future. No responsibility is accepted for damage to property or injury/death caused by the nominated trees.

Template 29/9/2015

Contents

1	Introduction	1
1.1	Purpose of this report	1
1.2	Proposal	1
1.3	Study area and subject trees	1
1.4	Documents and plans referenced	2
2	Method	1
2.1	Date of field investigation	1
2.2	Visual tree assessment	1
2.3	Retention value	1
2.4	Protection zones	2
2.4.1	Tree protection zone (TPZ)	2
2.4.2	Structural root zone (SRZ)	2
2.5	Root investigation	2
2.6	Impacts within the TPZ	3
3	Results	4
3.1	Council tree preservation controls	4
3.2	Results of field investigation	4
4	Recommendations and conclusions	6
4.1	Tree removal or pruning	6
4.2	Tree management plan	6
4.2.1	Mitigation measures	6
4.2.2	Tree protection measures	6
4.2.3	Hold points, inspection and certification	6
4.3	Offset planting	
4.4	Further studies	7
Refere	ences	8
Apper	ndix A Assessment rating system	9
Apper	ndix B AS 4970-2009 mitigation measures	11
Apper	ndix C Tree protection guidelines	12

List of figures

Figure 1: Study area and subject trees	1
Figure 2: Indicative TPZ and SRZ	2
Figure 3: Indicative zones of impact within the TPZ	3
List of tables	
Table 1: Results of the arboricultural assessment	5
Table 2: Schedule of works	7

Abbreviations

Abbreviation	Description
AQF	Australian Qualifications Framework
AS	Australian Standards
DBH	Diameter at Breast Height
ELA	Eco Logical Australia
m	Metre
mm	Millimetre
NDE	Non-Destructive Excavation
NO	Number
NSW	New South Wales
SP	Species
SRZ	Structural Root Zone
TPZ	Tree Protection Zone
VTA	Visual Tree Assessment

1 Introduction

1.1 Purpose of this report

Eco Logical Australia Pty Ltd (ELA) was commissioned by Transport for New South Wales (TfNSW) to prepare an arboricultural impact assessment for upgrade of Edgecliff Station.

The purpose of this report is to:

- identify the trees within the site that are likely to be affected by the proposed works
- assess the current overall health and condition of the subject trees
- evaluate the significance of the subject trees and assess their suitability for retention.

1.2 Proposal

The proposal is an easy access upgrade of Edgecliff Station and is part of the Transport Access Program. The key features of the proposed upgrade works include:

- installation of a new lift outside the paid station concourse area to provide access between the station concourse level and the bus interchange
- installation of a new lift inside the paid station concourse area to provide access between the station concourse level and the station platform
- partial demolition of the platform buildings to provide XXX on the platform
- provision of a new fire stair
- relocation of the existing ticket gates to increase circulation space within the paid station concourse area
- installation of new pedestrian crossings and pram ramps at the bus interchange to provide an accessible path of travel from the new lift to the existing bus stands
- widening of the existing pedestrian access ramp on New McLean Street to provide improved accessibility from New McLean Street to the station concourse level
- provision of three new kiss and ride spaces on New McLean Street
- new undercover bicycle rack on New McLean Street
- new pedestrian crossings and pram ramps across the bus interchange
- extension of the existing canopy at the bus interchange and installation of wind shields
- ancillary works including adjustments to lighting, CCTV, electrical upgrades, new seating, improvement to station communications systems (including CCTV cameras) and wayfinding signage.

1.3 Study area and subject trees

Edgecliff Station is bound by New South Head Road to the north, Ocean Street to the east and New Mclean Street to the south and west. Edgecliff is part of the Woollahra local government area (LGA).

A map of the study area in

Figure 1 shows the 12 subject trees.

1.4 Documents and plans referenced

The conclusions and recommendations of this report are based on the *Australian Standard, AS 4970-2009, Protection of Trees on Development Sites*, the findings from the site inspections and analysis of the following documents/plans:

- Edgecliff Station Upgrade preliminary design re-issue, architectural plans; Prepared by AECOM Architectus dated 27/10/2017
- Woollahra Council Local Environment Plan (LEP) 2014
- Woollahra Council Development Control Plan (DCP) 2015
- Woollahra Council Tee Management Policy (TMP) 2011.

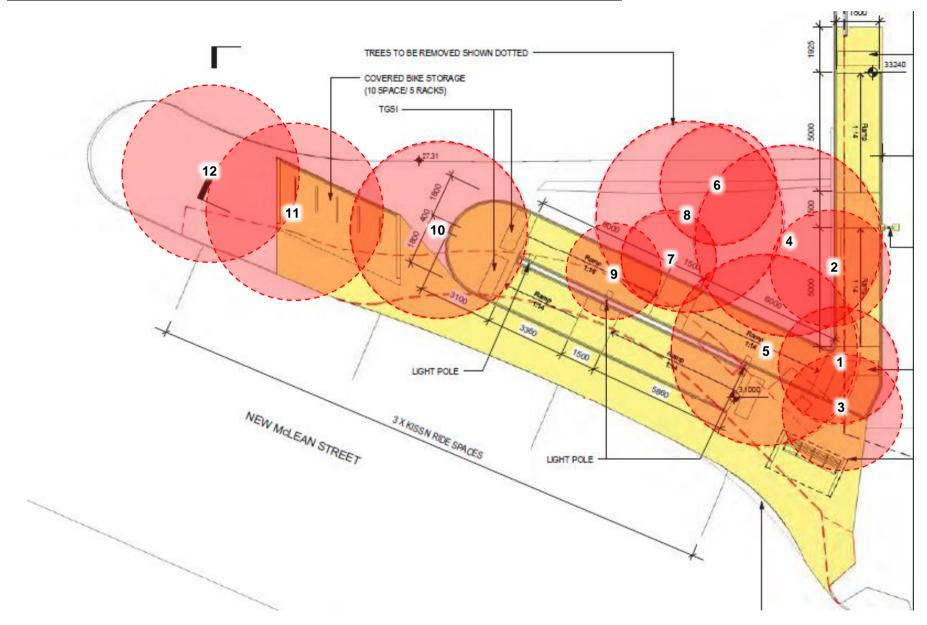


Figure 1: Study area and subject trees

2 Method

2.1 Date of field investigation

The subject trees were inspected on 10 October 2017 by a Level 5 Consulting Arborist.

2.2 Visual tree assessment

The subject trees were assessed in accordance with a stage one visual tree assessment (VTA) as formulated by Mattheck & Breloer (1994)¹, and practices consistent with modern arboriculture.

The following limitations apply to this methodology:

- Trees were inspected from ground level, without the use of any invasive or diagnostic tools and testing.
- Trees within adjacent properties or restricted areas were not subject to a complete visual inspection (i.e. defects and abnormalities may be present but not recorded).
- No aerial inspections or root mapping was undertaken.
- Tree heights, canopy spread and diameter at breast height (DBH) was estimated, unless otherwise stated.
- Tree identification was based on broad taxonomical features present and visible from ground level at the time of inspection.

2.3 Retention value

The retention value/importance of a tree or group of trees, is determined using a combination of environmental, cultural, physical and social values.

- High: These trees are considered important and should be retained and protected. Design
 modification or re-location of building/s should be considered to accommodate the setbacks
 as prescribed by Australian Standard AS4970 Protection of trees on development sites.
- Medium: These trees are moderately important for retention. Their removal should only be considered if adversely affected by the proposed works and all other alternatives have been considered and exhausted.
- **Low**: These trees are not considered important for retention, nor require special works or design modification to be implemented for their retention.

This tree retention assessment has been undertaken in accordance with the Institute of Australian Consulting Arboriculturists (IACA) Significance of a Tree, Assessment Rating System (STARS). Further details and assessment criteria are in **Appendix A**.

-

¹ VTA is an internationally recognised practice in the visual assessment of trees as prescribed by Mattheck, C. and Breloer, H. 1994. 'Field Guide for Visual Tree Assessment' *Arboricultural Journal*, Vol 18 pp 1-23.

2.4 Protection zones

2.4.1 Tree protection zone (TPZ)

The TPZ is the optimal combination of crown and root area (as defined by AS 4970-2009) that requires protection during the construction process. The TPZ is an area that is isolated from the work zone to insure no disturbance or encroachment occurs into this zone. Tree sensitive construction measures must be implemented if works are to proceed within the Tree Protection Zone.

2.4.2 Structural root zone (SRZ)

The SRZ is the area of the root system (as defined by AS 4970-2009) used for stability, mechanical support and anchorage of the tree. It is critical for the support and stability of the tree, and provides the bulk of mechanical support and anchorage. Severance of roots (>50 mmØ) within the SRZ is generally not recommended as it may lead to the destabilisation and/or decline of the tree.

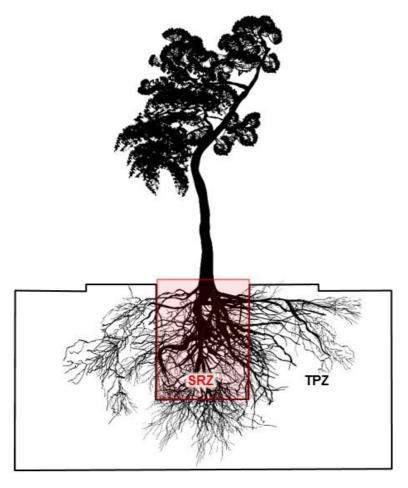


Figure 2: Indicative TPZ and SRZ

2.5 Root investigation

When assessing the potential impacts of encroachment into the TPZ consideration will need to be given to the location and distribution of the roots, including above or below ground restrictions affecting root growth. Location and distribution of roots may be determined through non-destructive excavation (NDE) methods such as hydro-vacuum excavation (sucker truck), air spade and manual excavation. Root investigation is used to determine the extent and location of roots within the zone of conflict. Root investigation does not guarantee the retention of the tree.

2.6 Impacts within the TPZ

- No impact (0%): No likely or foreseeable encroachment within the TPZ.
- Low impact (<10%): If the proposed encroachment is less than 10% (total area) of the TPZ, and outside of the SRZ, detailed root investigations should not be required. The area lost to this encroachment should be compensated for elsewhere, and be contiguous with the TPZ.
- Medium impact (<20%): If the proposed encroachment is greater than 10% of the TPZ and outside of the SRZ, the project arborist must demonstrate that the tree(s) remain viable. The area lost to this encroachment should be compensated for elsewhere, and be contiguous with the TPZ. All work within the TPZ must be carried out under the supervision of the project arborist.</p>
- High impact (>20%): If the proposed encroachment is greater than 20% of the TPZ the SRZ may be impacted. Tree sensitive construction techniques may be used for minor works within this area providing no structural roots are likely to be impacted, and the project arborist can demonstrate that the tree(s) remain viable. Root investigation by non-destructive methods is essential for any proposed works within this area.

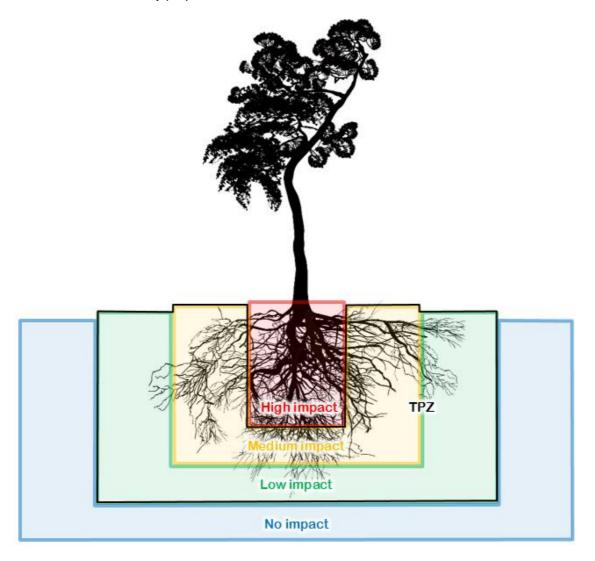


Figure 3: Indicative zones of impact within the TPZ

3 Results

3.1 Council tree preservation controls

Trees 1, 2, 3, 6, 7 are exempt under the conditions prescribed within the Woollahra Council - Development Control Plan (DCP) 2015. All remaining trees are protected under the Council's tree preservation controls.

3.2 Results of field investigation

Table 1 shows the results of the arboriculture assessment. Key points are:

- **High Impact (100%): 6** trees are located wholly within the proposed development. Under the current proposal, none of the subject trees can be successfully retained. Of these:
 - 3 trees are of high retention value
 - o 2 tree is of medium retention value
 - 1 trees are of low retention value
- **High Impact (>20%): 6** trees will be subject to a high impact of more than 20%. Under the current proposal, none of the subject trees can be successfully retained. Of these:
 - o 3 trees are of high retention value
 - 3 trees are of low retention value

Table 1: Results of the arboricultural assessment

ld.	Botanical name	Height (m)	Spread (m)	Health	Structure	Tree significance	Useful life expectancy	Retention value	DBH (mm)	TPZ (mm)	SRZ (mm)	Impact	Other notes
1	Celtis australis	7	5	Poor	Fair	Low	Long	Low	100	2000	1500	High: 100%	Subject tree is located inside the construction footprint
2	Celtis australis	6	4	Poor	Fair	Low	Long	Low	100	2000	1500	High: >20%	Subject tree is located inside the construction footprint
3	Celtis australis	9	4	Fair	Fair	Low	Long	Medium	150	2000	1500	High: 100%	Subject tree is located inside the construction footprint
4	Casuarina glauca	20	8	Good	Good	High	Long	High	550	6600	2600	High: >20%	Subject tree is located inside the construction footprint
5	Lophostemon confertus	15	7	Good	Fair	High	Long	High	400	4800	2300	High: 100%	Subject tree is located inside the construction footprint
6	Celtis australis	7	6	Fair	Poor	Low	Long	Low	100	2000	1500	High: >20%	Subject tree is located inside the construction footprint
7	Celtis australis	8	5	Poor	Fair	Low	Long	Low	150	2000	1500	High: >20%	Subject tree is located inside the construction footprint
8	Eucalyptus tereticornis	17	6	Fair	Fair	Medium	Long	High	250	3000	1900	High: >20%	Subject tree is located inside the construction footprint
9	Casuarina glauca	7	2	Good	Good	Low	Long	Low	100	2000	1500	High: 100%	Subject tree is located inside the construction footprint
10	Lophostemon confertus	16	9	Good	Fair	Medium	Long	High	400	4800	2300	High: 100%	Subject tree is located inside the construction footprint
11	Eucalyptus tereticornis	12	9	Good	Fair	Medium	Long	High	250	3000	1900	High: 100%	Subject tree is located inside the construction footprint
12	Ulmus parvifolia	7	8	Good	Fair	Medium	Long	High	250	3000	1900	High: >20%	Subject tree is located inside the construction footprint

© ECO LOGICAL AUSTRALIA PTY LTD

4 Recommendations and conclusions

4.1 Tree removal or pruning

- All tree work must be in accordance with Australian Standard AS 4373-2007, Pruning of Amenity Trees and the NSW WorkCover Code of Practice for the Amenity Tree Industry (1998).
- All tree work is to be carried out by an arborist with a minimum AQF Level 3 qualification in Arboriculture.
- Permission must be granted from the relevant consent authority, prior to removing or pruning of any of the subject trees.
- A tree management plan (see below) should be implemented for all trees proposed to be retained

4.2 Tree management plan

4.2.1 Mitigation measures

Encroachment within the TPZ must be offset with a range of mitigation measures to ensure that impacts to the subject tree(s) are reduced or restricted wherever possible. Mitigation must be increased relative to the level of encroachment within the TPZ to ensure the subject tree remains viable. **Appendix B** outlines mitigation requirements under AS 4970-2009 within each category of encroachment.

4.2.2 Tree protection measures

The following tree protection measures will be required if trees are retained:

- Tree protection fencing must be established around the perimeter of the TPZ. If the protective
 fencing requires temporary removal, trunk, branch and ground protection must be installed
 and must comply with AS 4970-2009 Protection of trees on development sites. Existing
 fencing and site hoarding may be used as tree protection fencing.
- If temporary access for machinery is required within the TPZ, ground protection measures will be required. The purpose of ground protection is to prevent root damage and soil compaction within the TPZ. Ground protection may include a permeable membrane such as geotextile fabric beneath a layer of mulch, crushed rock or rumble boards.
- Any additional construction activities within the TPZ of the subject trees must be assessed and approved by the project arborist, and must comply with AS 4970-2009 - Protection of trees on development sites.

Further information and guidelines on tree protection is in **Appendix C**.

4.2.3 Hold points, inspection and certification

The approved tree protection plan must be available onsite prior to the commencement of works, and throughout the entirety of the project. To ensure the tree protection plan is implemented, hold points have been specified in the schedule of works below. It is the responsibility of the principal contractor to complete each of the tasks.

Once each stage is reached, the work will be inspected and certified by the project arborist and the next stage may commence. Alterations to this schedule may be required due to necessity, however, this shall be through consultation with the project arborist only.

Table 2: Schedule of works

	Prior to demolition and site establishment indicate clearly (with spray paint on trunks)					
Pre-construction	trees marked for removal only.					
	Tree protection (for trees that will be retained) shall be installed prior to demolition and					
	site establishment, this will include mulching of areas within the TPZ					
	Scheduled inspection of trees by the project arborist should be undertaken monthly					
During construction	during the construction period.					
	Inspection of trees by project arborist after all major construction has ceased, following					
	the removal of tree protection measures.					
Post construction	Final inspection of trees by project arborist.					

4.3 Offset planting

Any loss of trees should be offset with replacement planting in accordance with the TfNSW offset policy. Species selection should be undertaken in consultation with Woollahra Council, with consideration to the following species:

- Angophora costata (Sydney Red Gum)
- Angophora floribunda (Rough barked Apple)
- Backhousia citriodora (Lemon Scented Myrtle)
- Eucalyptus crebra (Narrow Leaf Ironbark)
- Eucalyptus sideroxylon (Mugga Ironbark)
- Melaleuca linariifolia (Snow in Summer)
- Syncarpia glomulifera (Turpentine)

4.4 Further studies

Additional studies may be needed to determine if the environmental impact of proposed tree work is likely to be significant. These studies could include ecological and visual impact assessments.

References

Australian Standard, AS 4373-2007, Pruning of Amenity Trees.

Australian Standard, AS 4970-2009, Protection of Trees on Development Sites.

Harris, R., Clark, J., Matheny, N. and Harris, V. 2004. *Arboriculture: Integrated Management of Landscape Trees, Shrubs and Vines*, Upper Saddle River, N.J.: Prentice Hall, London

Mattheck, C. 2007. *Updated field guide for visual tree assessment*. Karlsruhe: Forschungszentrum Karlsruhe.

WorkCover NSW. 1998. Code of Practice: Amenity Tree Industry

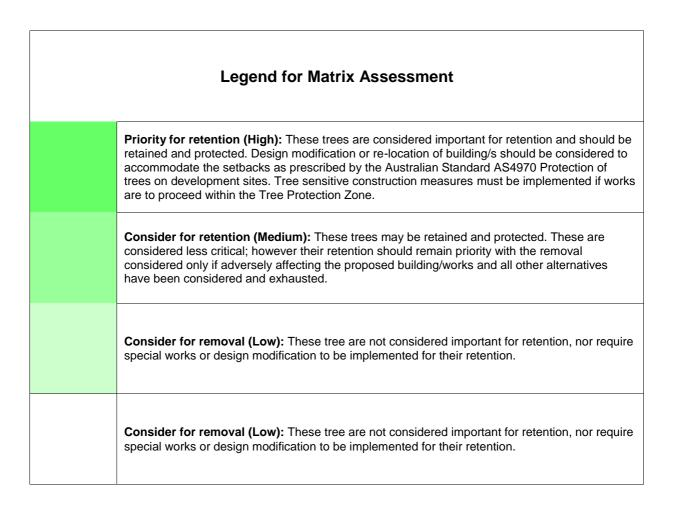
Institute of Australian Consulting Arboriculturists (IACA) 2010. *IACA Significance of a Tree, Assessment Rating System (STARS).* Australia, www.iaca.org.au

Appendix A Assessment rating system

Tree Significance - Assessment Criteria - STARS[©] Low Medium High The tree is in fair-poor condition The tree is in fair to good condition The tree is in good condition and and good or low vigour. good vigour The tree has form typical or The tree has form atypical of the atypical of the species The tree has a form typical for the species species The tree is a planted locally The tree is not visible or is partly indigenous or a common species The tree is a remnant or is a visible from the surrounding with its taxa commonly planted in planted locally indigenous properties or obstructed by other specimen and/or is rare or the local area vegetation or buildings uncommon in the local area or of botanical interest or of substantial The tree is visible from surrounding The tree provides a minor properties, although not visually age. contribution or has a negative prominent as partially obstructed by impact on the visual character and other vegetation or buildings when The tree is listed as a heritage item, viewed from the street amenity of the local area threatened species or part of an endangered ecological community The tree is a young specimen The tree provides a fair contribution or listed on Councils significant tree which may or may not have to the visual character and amenity register reached dimensions to be of the local area protected by local Tree The tree is visually prominent and Preservation Orders or similar The tree's growth is moderately visible from a considerable distance protection mechanisms and can restricted by above or below when viewed from most directions ground influences, reducing its within the landscape due to its size easily be replaced with a suitable ability to reach dimensions typical and scale and makes a positive specimen for the taxa in situ contribution to the local amenity. The tree's growth is severely restricted by above or below The tree supports social and ground influences, unlikely to reach cultural sentiments or spiritual dimensions typical for the taxa in associations, reflected by the situ - tree is inappropriate to the broader population or community site conditions group or has commemorative values. The tree is listed as exempt under The tree's growth is unrestricted by the provisions of the local Council Tree Preservation Order or similar above and below ground protection mechanisms influences, supporting its ability to reach dimensions typical for the The tree has a wound or defect that taxa in situ - tree is appropriate to has the potential to become the site conditions. structurally unsound. The tree is an environmental pest species due to its invasiveness or poisonous/allergenic properties. The tree is a declared noxious

weed by legislation

Tree Significance						
		High	Medium		Low	
ctancy	Long >40 years					
Useful Life Expectancy	Medium 15-40 years					
	Short <1-15 years					
	Dead					



Appendix B AS 4970-2009 mitigation measures

Impact	Requirements under AS 4970-2009	Mitigation (design phase)	Mitigation (construction phase)
Low impact (<10%)	The area lost to this encroachment should be compensated for elsewhere, contiguous with the TPZ. Detailed root investigations should not be required.	• N/A	The area lost to this encroachment should be compensated for elsewhere, contiguous with the TPZ. Tree protection must be installed.
Medium impact (<20%)	 The project arborist must demonstrate the tree(s) would remain viable. Root investigation by non-destructive methods may be required. Consideration of relevant factors including: Root location and distribution, tree species, condition, site constraints and design factors. The area lost to this encroachment should be compensated for elsewhere, contiguous with the TPZ. 	 The following design changes should be considered to retain trees where practicable, considering the retention value of the tree and the complexity and cost of the change. Relocate services/pathways outside of tree protection zones Design services to be installed at a minimum depth of 1200mm below ground to avoid impact to the root zones of trees. Design pathways to be installed on or above grade, minimising/eliminating excavation within tree protection zones. Design pathways using porous materials (eco-paving, porous asphalt, decomposed granite) to allow water and oxygen to reach the root zone. Design pathways using tree sensitive techniques (pier and beam, suspended slabs). The area lost to encroachment should be compensated for elsewhere, contiguous with the TPZ. 	The area lost to this encroachment should be compensated for elsewhere, contiguous with the TPZ. The project arborist would be consulted for any works within the TPZ. Tree protection must be installed. Tree sensitive techniques can be used to install services within the TPZ. Horizontal directional drilling (HDD), boring, non-destructive excavation (NDE). Location and distribution of roots may be determined through non-destructive excavation (NDE) methods such as hydro-vacuum excavation (sucker truck), air spade and manual excavation.
High impact (>20%)		 Relocate services/pathways outside of tree protection zones Design services to be installed at a minimum depth of 1200 mm below ground to avoid impact to the root zones of trees. Design pathways to be installed on or above grade, minimising/eliminating excavation within tree protection zones. Design pathways using porous materials (eco-paving, porous asphalt, decomposed granite) to allow water and oxygen to reach the root zone. The area lost to encroachment can be compensated for elsewhere, contiguous with the TPZ. 	As above Removal of existing hard surfaces should be undertaken manually to avoid root damage. Tree sensitive techniques can be used to install the services: Horizontal directional drilling (HDD), boring, non-destructive excavation (NDE).

Appendix C Tree protection guidelines

The following tree protection guidelines must be implemented during the construction period in the event that no tree-specific recommendations are detailed.

Tree protection fencing

The TPZ is a restricted area delineated by protective fencing or the use of an existing structure (such as a wall or fence).

Trees that are to be retained must have protective fencing erected around the TPZ (or as specified in the body of the report) to protect and isolate it from the construction works. Fencing must comply with the *Australian Standard, AS 4687-2007, Temporary fencing and hoardings*.

Tree protection fencing must be installed prior to site establishment and remain intact until completion of works. Once erected, protective fencing must not be removed or altered without the approval of the project arborist.


If the protective fencing requires temporary removal, trunk, branch and ground protection must be

installed and must comply with AS 4970-2009, Protection of Trees on Development Sites.

Tree protection fencing shall be:

• Enclosed to the full extent of the TPZ (or as specified in the Recommendations and Tree Protection Plan).

- Cyclone chain wire link fence or similar, with lockable access gates.
- Certified and Inspected by the Project Arborist.
- Installed prior to the commencement of works.
- Prominently signposted with 300mm x 450mm boards stating "NO ACCESS - TREE PROTECTION ZONE".



Crown protection

Tree crowns/canopy may be injured or damaged by machinery such as; excavators, drilling rigs, trucks, cranes, plant and vehicles. Where crown protection is required, it will usually be located at least one meter outside the perimeter of the crown.


Crown protection may include the installation of a physical barrier, pruning selected branches to establish clearance, or the tying/bracing of branches.

Trunk protection

Where provision of tree protection fencing is impractical or must be temporarily removed, truck protection shall be installed for the nominated trees to avoid accidental mechanical damage.

The removal of bark or branches allows the potential ingress of micro-organisms which may cause decay. Furthermore, the removal of bark restricts the trees' ability to distribute water, mineral ions (solutes), and glucose.

Trunk protection shall consist of a layer of either carpet underfelt, geotextile fabric or similar wrapped around the trunk, followed by 1.8 m lengths of softwood timbers aligned vertically and spaced evenly around the trunk (with an approx. 50 mm gap between the timbers).



The timbers must be secured using galvanised hoop strap (aluminium strapping). The timbers shall be wrapped around the trunk but not fixed to the tree, as this will cause injury/damage to the tree.

Ground protection

Tree roots are essential for the uptake/absorption of water, oxygen and mineral ions (solutes). It is essential to prevent the disturbance of the soil beneath the dripline and within the TPZ of trees that are to be retained. Soil compaction within the TPZ will adversely affect the ability of roots to function correctly.

If temporary access for machinery is required within the TPZ ground protection measures will be required. The purpose of ground protection is to prevent root damage and soil compaction within the TPZ. Ground protection may include a permeable membrane such as geotextile fabric beneath a layer of mulch, crushed rock or rumble boards.

If the grade is to be raised within the TPZ, the material should be coarser or more porous than the underlying material.

Root protection & pruning

If incursions/excavation within the TPZ are unavoidable, exploratory excavation (under the supervision of the Project Arborist) using non-destructive methods may be considered to evaluate the extent of the root system affected, and determine whether or not the tree can remain viable.

If the project arborist identifies conflicting roots that requiring pruning, they must be pruned with a sharp implement such as; secateurs, pruners, handsaws or a chainsaw back to undamaged tissue. The final cut must be a clean cut.

Underground services

All underground services should be routed outside of the TPZ. If underground services need to be installed within the TPZ, they should be installed using horizontal directional drilling (HDD). The horizontal drilling/boring must be at minimum depth of 600mm below grade. Trenching for services is to be regarded as "excavation"









